



Science and technology for sustainablebeaches in a climate change scenario











MINISTERIO DE AMBIENTE



Coastal change detection of the South-Western Peninsula of Trinidad, using GIS and remote sensing techniques (2014-2023)

Caribbean Sea Comission of the Association of Caribbean States – <u>First Conference</u>

Aleem Kalloo*, Deanesh Ramsewak and Arthur Potts

Centre for Maritime and Ocean Studies, Chaguaramas Campus, The University of Trinidad and Tobago, 962-968 Western Main Road, Chaguaramas, Carenage 110804, Trinidad and Tobago;

* Correspondence: aleem.kalloo566@we.utt.edu.tt





Outline

- Introduction
 - Study Area
 - Why was this study chosen?
- Methodology
- Results & Discussion
- Conclusion
- How does this relate to Integrated Coastal and Ocean Management (ICOM)?
- Acknowledgments
- References



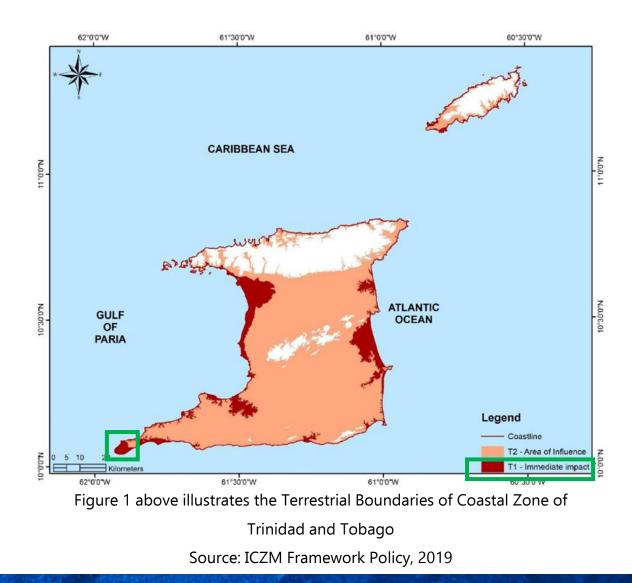
Goal

To assess coastal change in the south-western (SW) Peninsula (2014-2023)
 2023)

Objectives

- identify the areas along the south-western peninsula that have experienced significant changes.
- develop a classification scheme using previous literature, maps and knowledge of the area.
 knowledge of the area.
- conduct field surveys to collect field points to conduct accuracy and verification assessments.
- map the land-use/ land cover (LULC) changes within the coastal zone of the south-western the south-western peninsula, Trinidad.
- calculate the land cover changes within the SW Peninsula.







- Trinidad and Tobago (T&T) has a diverse shoreline as any other coast around the world (Kenny, 2002; Darsan et al., 2012).
- Indicators that coastal erosion is likely to occur at the South coast
 - young and unconsolidated sediments
 - flow of water within the Columbus Channel (Kenny, 2002; Chee et al., 2014)





- What is land use/ land cover (LULC)?
- Land use –refers to the interface between the land cover and human activities in the environment (FAO, 2000).
- Land cover can be defined as the biophysical cover that is present on the Earth's surface (Rai et al., 2017).
- The conversion of undeveloped land into cultivated land, grassland, woodland, infrastructure, and human settlement is known as land use change (Islam, 2020).



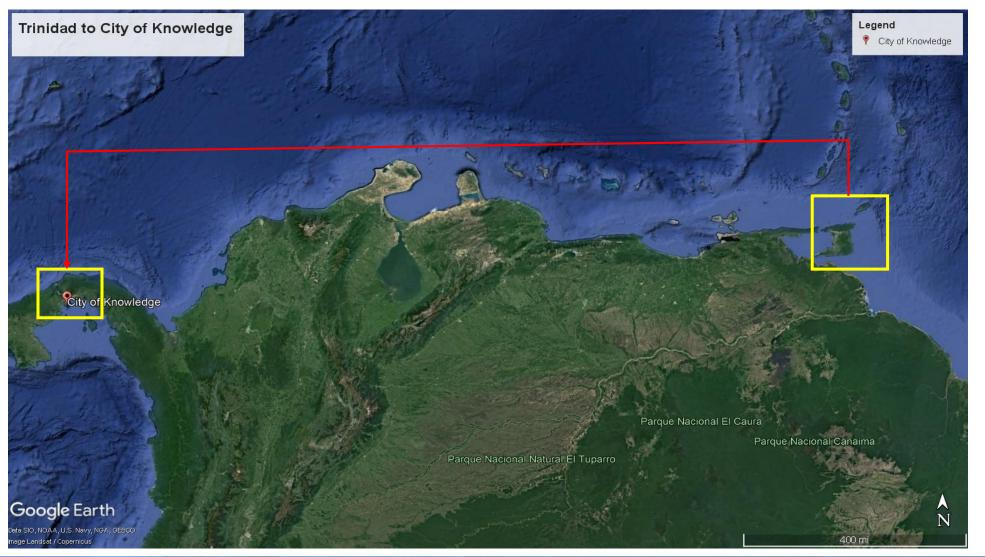




- Various unsupervised and supervised classification approaches have been used on LULC research (Alphan 2005; Ekerun, 2007; Dewidar & Frihy, 2010; Abualtayef et al., 2021).
- Supervised vs Unsupervised
- Supervised "the user develops the spectral signatures of known categories, such as urban and forest, and then the software assigns each pixel in the image to the cover type to which its signature is most comparable" (Eastman, 2003).
- Unsupervised an algorithm is selected to locate a predetermined number of clusters using a collection of remotely sensed data. This strategy can be utilised without prior knowledge of the ground



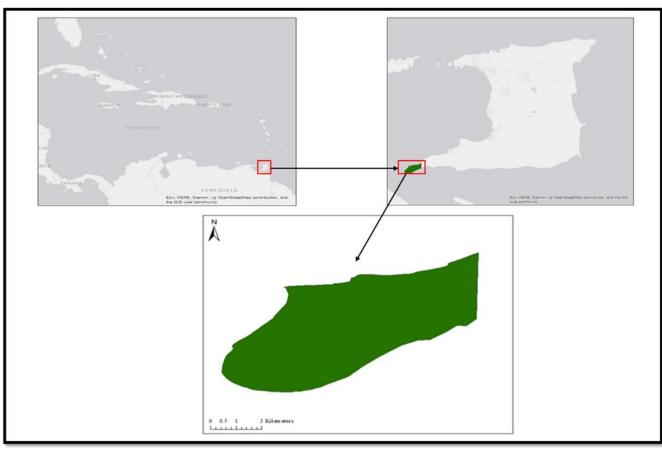
Study Area – Trinidad & Tobago to The City of Knowledge, Panama



Source: Google Maps, 2023 9



Study Area



- Located southernmost end of the Caribbean Island chain between 10° 02′ -10° 50′N latitude and 60° 55′ -61° 56′W longitude (Juman & Hassanali, 2013).
- SW peninsula study area is approx.
 35.62 km²



Why this study area?

Sinanan: Cedros erosion can't repair



Image 4 above displays newspaper clipping at SW Trinidad Source: Moreno, 2018

Hungry sea bites into Cedros

'What is that word? Migration? Leaving here is very sad...'



Image 5 above displays newspaper clipping at SW Trinidad Source: Mohammed, 2018

Dry season accelerates red palm mite

Coconut estates under attack



Image 6 above displays coconut estate in SW Trinidad Source: De Silva. 2019



Methodology

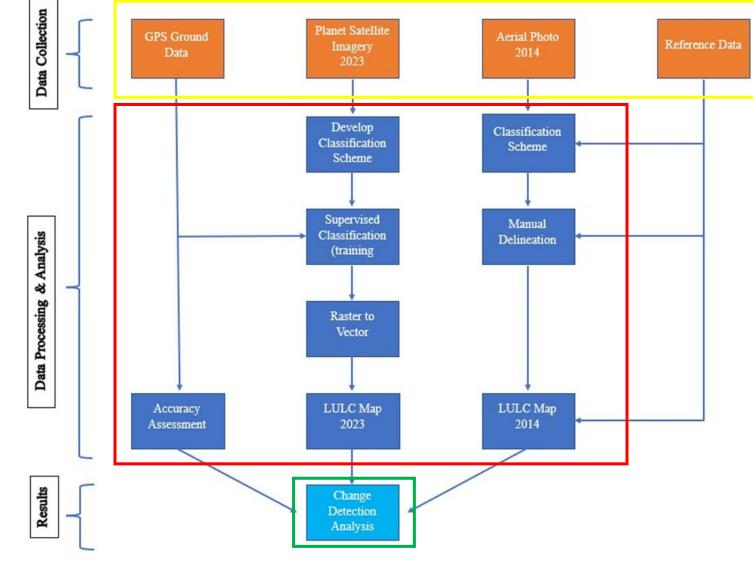


Figure 3 illustrates methodological flowchart



Data collection and acquisition

- Satellite imagery was obtained from Planet's database (2023)
- Aerial photography was obtained from ArcGIS online database (2014)
- Ancillary data included the ground truth points collected using the Geographical Positioning System (GPS)

Planet's satellite imagery was pre-processed

- Mosaicking
- Clipping



Image Classification

7 classes were developed for this project:









Images 7 – 13 illustrates LULC features at the SW peninsula, Trinidad Source: Kalloo, 2023



Data collection and acquisition

GPS Ground Data Collection

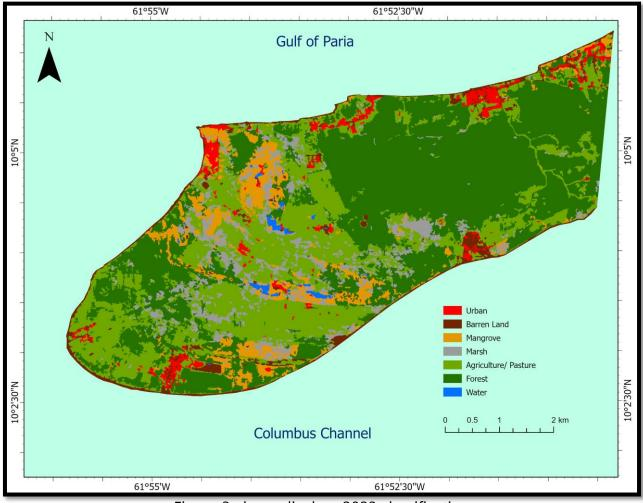
- Field Day 12th April 2023
- Collected GPS points (accuracy and verification points)

A total of 122 points were collected

82 were accuracy points and 40 were verification points.



Supervised Classification – 2023 imagery





Manual Delineation – 2014 imagery

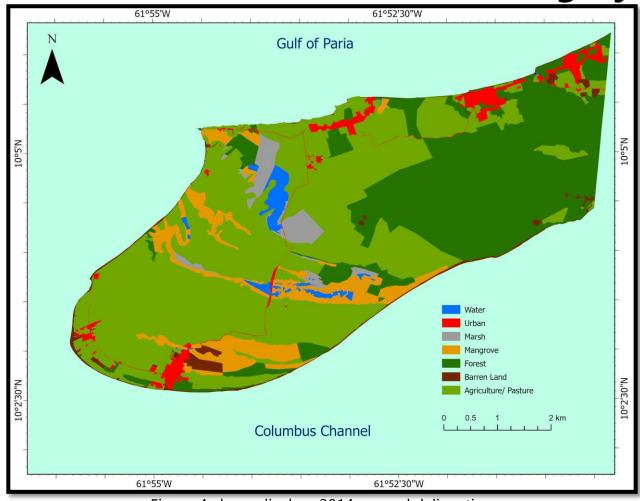


Figure 4 above displays 2014 manual delineation



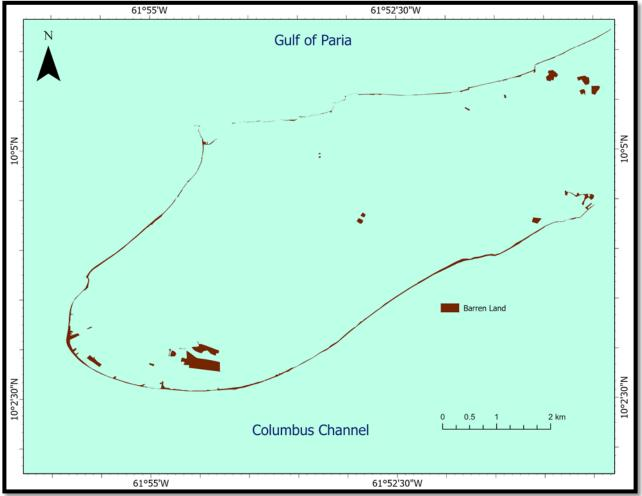


Figure 5 above displays Barren Land only



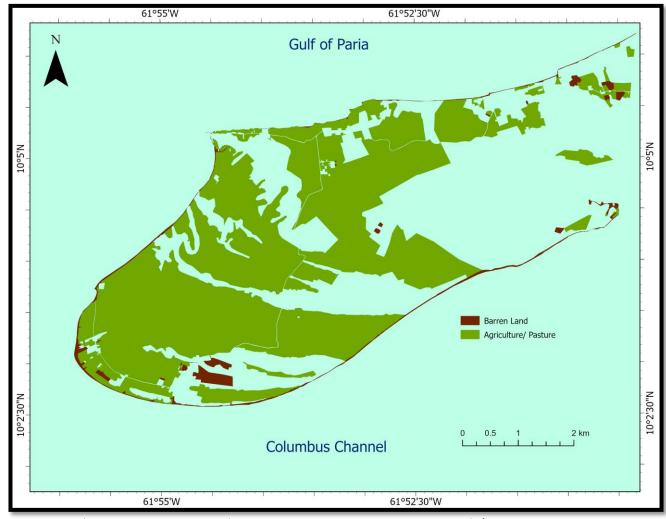


Figure 6 above displays Barren Land & Agri/Pasture only



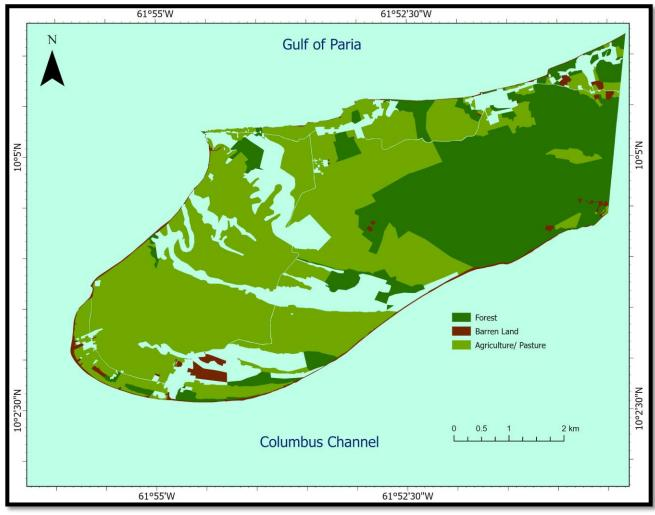
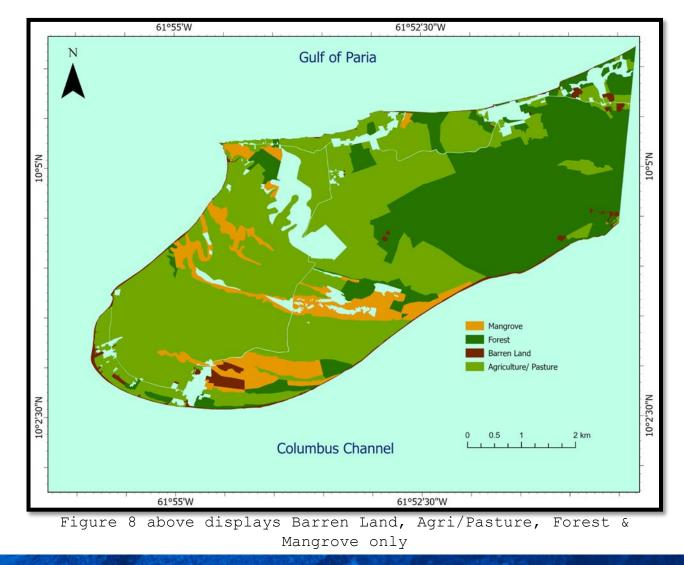


Figure 7 above displays Barren Land, Agri/Pasture & Forest







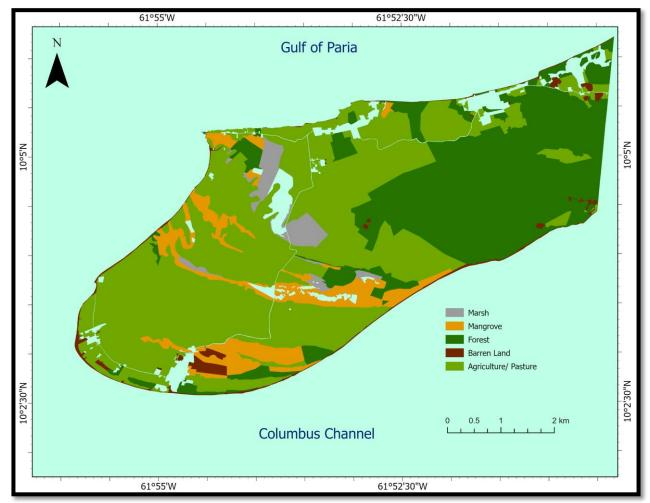
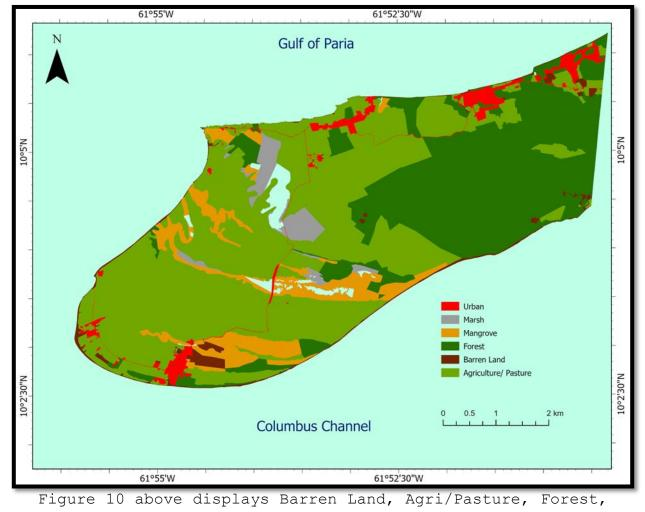


Figure 9 above displays Barren Land, Agri/Pasture, Forest, Mangrove & Marsh only





Mangrove, Marsh & Urban only



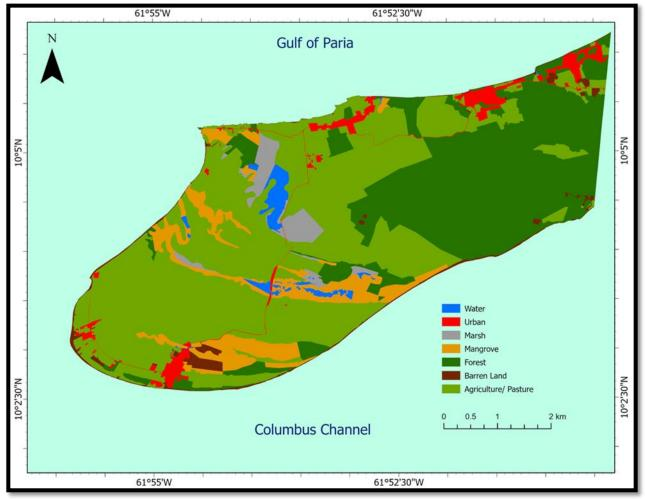


Figure 11 above displaying all classes



Accuracy Assessment

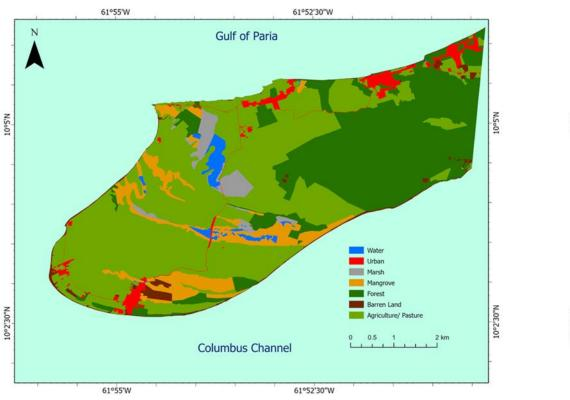
Can be used to determined

- User's accuracy
- Producer's accuracy
- Overall accurac= 79.27%



Results and Discussion – Change detection analysis

Figure 12



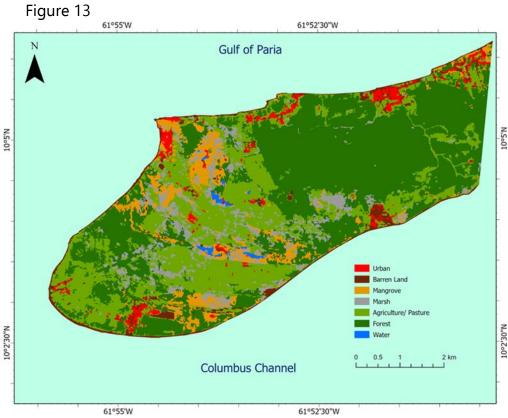


Figure 12 & 13 above a contrast of 2014 (left) and 2023 (right) maps



Results and Discussion – Change detection analysis

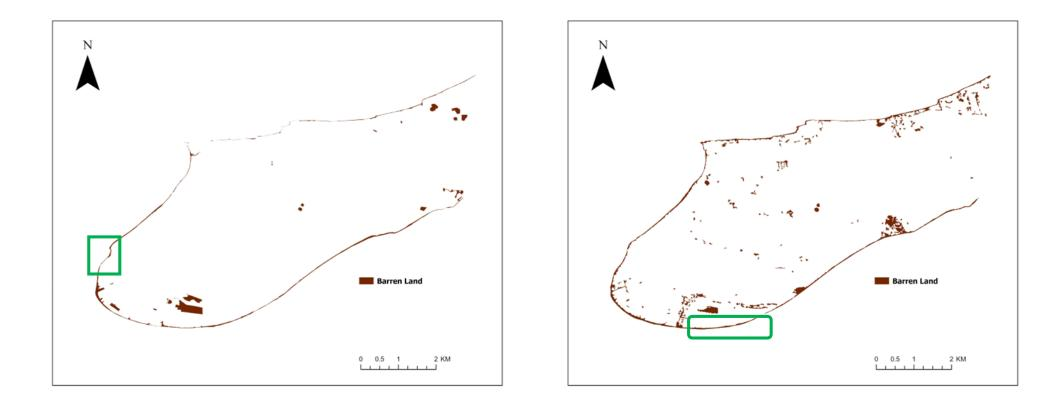


Figure 14 above displays change in Barren Land between 2014 (left) and 2023 (right)



Results and Discussion – Change detection analysis

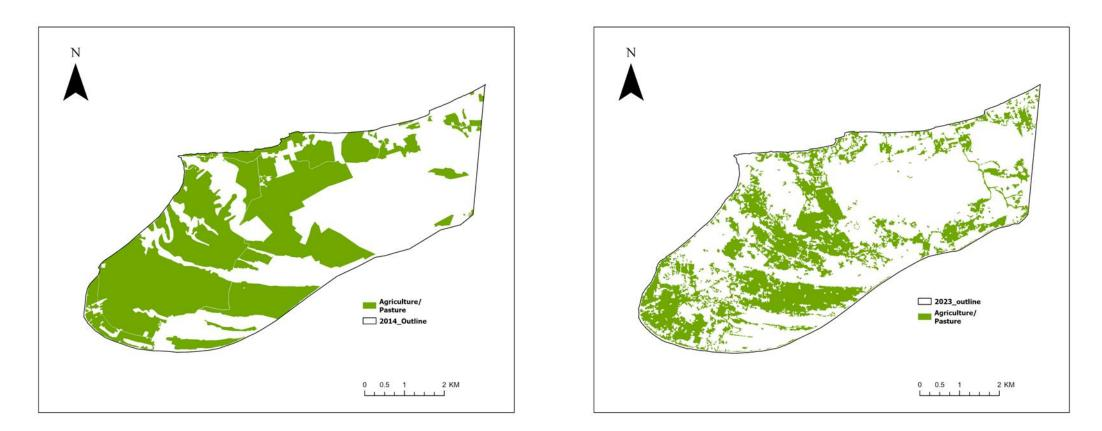


Figure 15 above displays change in Agriculture/ Pasture between 2014 (left) and 2023 (right)



Results and Discussion – Change Detection Analysis



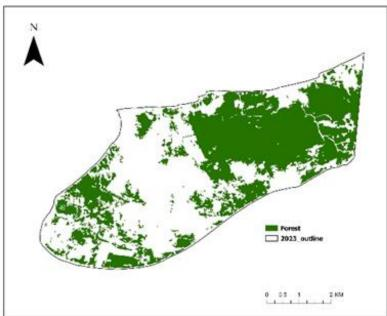


Figure 16 displays change in Forest between 2014 (left) and 2023 (right)



Results and Discussion – Change Detection Analysis

Quantitative Assessment of land use/cover change on the SW peninsula for the period 2014 - for the period 2014 - 2023

Land use/ cover		2014 (km ²⁾	2023 (km²)	Land use/	Land use/
class				cover change	cover change
				(km²)	(%)
	Urban	1.25	1.14	- 0.11	- 8.80
Barren Land		0.80	1.50	0.70	87.50
Mangrove		2.80	2.60	- 0.20	- 7.14
Marsh		1	2.70	1.70	170
Agriculture/ Pasture		18.15	11	-7.15	- 39.39
Forest		11	16.60	5.60	50.90
Water		0.60	0.20	- 0.40	-66.66

Table 1 above represents the Quantitative Assessment of LULC change for 2014 - 2023



Conclusion

Quantitative Assessment of land use/cover change on the SW peninsula for the period 2014 –

for the period 2014 – 2023 indicated:

- 87.50% increase in Barren Land
- 8.80% decrease in Urban
- 39.39% decrease in Agriculture/ Pasture
- 50.90% increase in Forest
- 170% increase in Marsh
- 7.14% decrease in Mangrove
- 66.66% decrease in Water



How does this relate to ICOM?

Anthropogenic activities along the coast can have both positive and negative impacts on the negative impacts on the natural environment (Davis, 2019).

- Sediment and runoff
- Increase pollutants

By engaging in LULC studies, we achieve greater awareness of land cover features that cover features that can be used to develop and implement measures to protect our to protect our marine biodiversity.



Acknowledgments

The University of Trinidad and Tobago (UTT) – Marine Sciences Department

Assistant Professor in Practice – Mr. Deanesh Ramsewak (UTT)

Associate Professor – Dr. Arthur Potts (UTT)

Assistant Professor – Dr. Amaila Hosein (UTT)



References

Abualtayef. M., Abd-Rabou. M., Afifi. S., Abd-Rabou. A, seif. Ahmed. & Masria. A. (2021). Change detection of Gaza coastal zone Change detection of Gaza coastal zone using GIS and remote sensing techniques. *Journal of Coastal Conservation (2021) 25:36*



References

Ekercin. S. (2007). Coastline Change Assessment at the Aegean Sea Coasts in Turkey Using Multitemporal Landsat Imagery. *Journal of Coastal Research 23 (3): 691-698.* doi:10.2112/04-0398.1.

Eastman. R. (2003). Guide to GIS and image processing. International Journal of Geosciences, Vol.8 No.4.

FAO. (2000). Land cover classification system: Classification concepts and user manual (with CD-ROM)). Rome, 179 pp. ISBN 92-5-104216-0.

Hasmadi. M., HZ. P. MF. S. (2009). Evaluating supervised and unsupervised techniques for land cover mapping using remote sensing data. *Malaysian Journal of Society and Space 5 issue 1 (1 - 10) 2009*, ISSN 2180-2491.

Islam. M. S., Uddin. M. A. & Hossain. M. A. (2020). Assessing the dynamics of land cover and shoreline changes of Nijhum Dwip (Island) of Bangladesh using remote sensing and GIS techniques. Regional Studies in Marine Science. doi: https://doi.org/10.1016/j.rsma.2020.101578

Juman. R. & Hassanali. K. (2013). Mangrove conservation in Trinidad and Tobago, West Indies. In: Mangrove Ecosystems. ISBN: 978-1-62808-714-7

Kenny. J. (2002). The changing coastline of the Cedros Peninsula, Trinidad. Living World, J. Trinidad and Tobago Field Naturalists' Club, 2002. <u>https://ttfnc.org/livingworld/index.php/lwj/article/view/kenny2002</u>



References

MacLean. M. & Congalton. R. (2012). Map accuracy assessment issues using an object-oriented approach. ASPRS 2012 Annual Conference Sacramento, California. March 19-23, 2012.

Ministry of Planning and Development (2019). Integrated Coastal Zone Management (ICZM Framework Policy). <u>http://www.iczm.gov.tt/wp-content/uploads/2019/04/Draft-Integrated-Coastal-Zone-Management-</u> Policy-Framework-Amended-April-2019

Mohammed. S. (2018). Hungry sea bites into Cedros. Daily Express. https://trinidadexpress.com/news/local/hungry-sea-bites-into-cedros/article_575288e4-1fbc-11e8-bc63-Ofa46245f52a.html

Moreno. C. (2018) Cedros erosion can't repair. Trinidad and Tobago Newsday. https://newsday.co.tt/2018/03/11/sinanan-cedros-erosion-cant-repair/

Rai. R., Zhang. Y., Basanta. P., Shicheng. K. & Narendra. R., (2017). A Synthesis of Studies on Land Use and Land Cover Dynamics during 1930-2015 in Bangladesh. *Sustainability*, *9*, *1866;* doi:10.3390/su9101866

Topaloğlu. R. H., Sertel. E., & Musaoğlu. N. (2016). Assessment of classification accuracies of sentinel-2 and landsat-8 data for land cover/use mapping. International archives of the photogrammetry, remote sensing & spatial Information Sciences, 41.